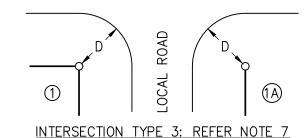
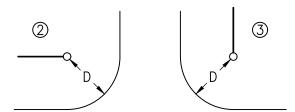
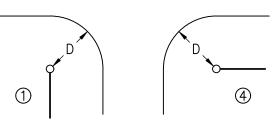


UNDIVIDED ARTERIAL ROAD





INTERSECTION OF UNDIVIDED ARTERIAL ROADS



INTERSECTION TYPE 4: REFER NOTE 8

## DIMENSION D DETAILS (REFER NOTE 1) ROAD TYPE CONDITIONS D (mm) LOCAL ROADS KERB AND GUTTER 300 LOCAL ROADS MOUNTABLE / SEMI MOUNTABLE KERB 600 LOCAL ROADS UNKERBED 600 ARTERIAL ROADS ALL KERB CONDITIONS 600 RURAL ROADS UNKERBED 600

## NOTES:

- 1. DIMENSION D TO BE MEASURED FROM THE PART OF THE POST OR END OF THE SIGN NEAREST THE ROAD TO THE FACE OF THE KERB. ON UNKERBED ROADS D IS TO BE MEASURED TO THE OUTER EDGE OF THE ROAD SHOULDER, LINE OF GUIDE POSTS OR FACE OF GUARDRAIL.
- 2. MULTIPLE STREET SIGNS TO BE MOUNTED ON DIFFERENT HORIZONTAL PLANES UNLESS MAXIMUM HEIGHT IS REQUIRED.
- 3. SIGNS NOT TO BE OFFSET > 3m FROM THE LINE OF THE EDGE OF THE APPROACH ROAD.
- 4. STREET NAME SIGNS DISPLAYING THE NAMES OF EACH ROAD TO BE INSTALLED AT INTERSECTIONS EXCEPT FOR ARTERIAL ROAD NAME SIGNS WHICH SHOULD BE PLACED AT REGULAR INTERVALS, AT INTERSECTIONS WITH OTHER ARTERIAL ROADS AND AT INTERSECTIONS WITH MORE SIGNIFICANT LOCAL ROADS.
- 5. FOR INTERSECTION TYPE 1 ROAD NAMES TO BE PLACED AT EITHER (1) OR (2) UNLESS THE ROAD CHANGES NAME, THEN IT IS TO BE PLACED AT BOTH (1) AND (2).
- 6. FOR INTERSECTION TYPE 2 LOCAL ROAD NAME REQUIRED AT EITHER 1 OR 1A, LOCAL ROAD NAME AT 2 IS OPTIONAL. ARTERIAL ROAD NAME TO BE PLACED AS PER NOTE 4 AT 2.
- 7. FOR INTERSECTION TYPE 3 LOCAL ROAD NAME REQUIRED AT EITHER ① OR ① A, IF THE LOCAL ROAD NAME CHANGES OR IT IS NOT VISIBLE FROM BOTH APPROACHES OF THE ARTERIAL ROAD THEN IT IS ALSO TO BE PLACED AT ② OR ②A). ARTERIAL ROAD NAME TO BE PLACED AS PER NOTE 4 AT ONE OF THE CORNERS, IF IT IS NOT VISIBLE FROM BOTH LOCAL ROAD APPROACHES IT IS ALSO TO BE PLACED AT THE OPPOSITE CORNER.
- 8. FOR INTERSECTION TYPE 4 ROAD NAMES TO BE PLACED AT ALL FOUR POSITIONS.
- 9. FOR OTHER INTERSECTION TYPES REFER TO AS1742.5.
- 10. TO BE READ IN CONJUNCTION WITH SD119B & SD119C

A ORIGINAL ISSUE KC 25/01/21
SSUE AMENDMENTS DRAWN DATE

WINGECARRIBEE
SHIRE COUNCIL

SCALE NTS
SHEET SIZE: A3

GROUP MANAGER
INFRASTRUCTURE SERVICES
D.L

WINGECARRIBEE SHIRE COUNCIL

STANDARD DRAWING — STREET NAME SIGN INSTALLATION DETAILS

DATE: 25/01/2021 | PLAN No: SD119A | SHEET 1 OF 3 | ISSUE A